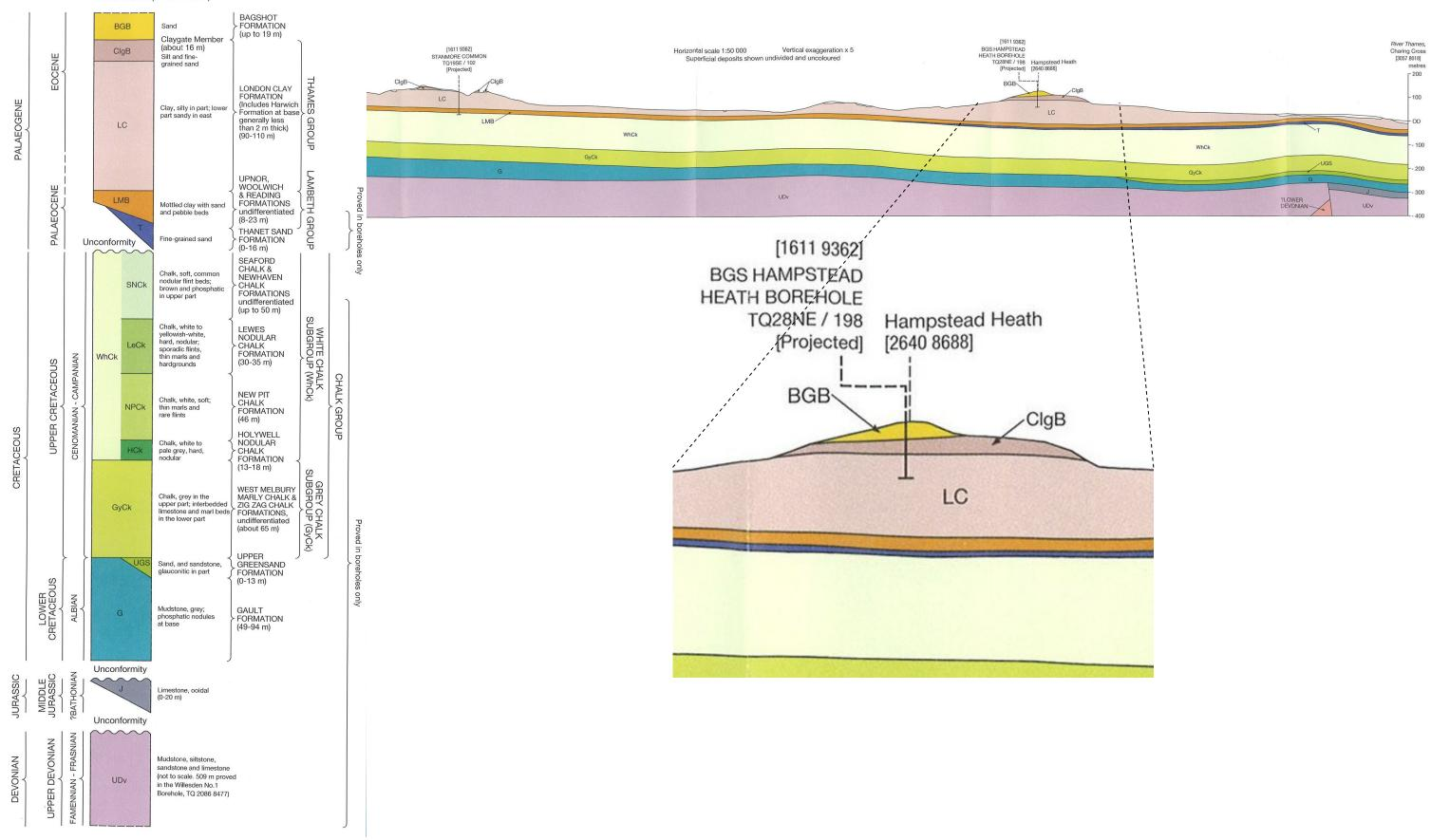


## GENERALIZED VERTICAL SECTION

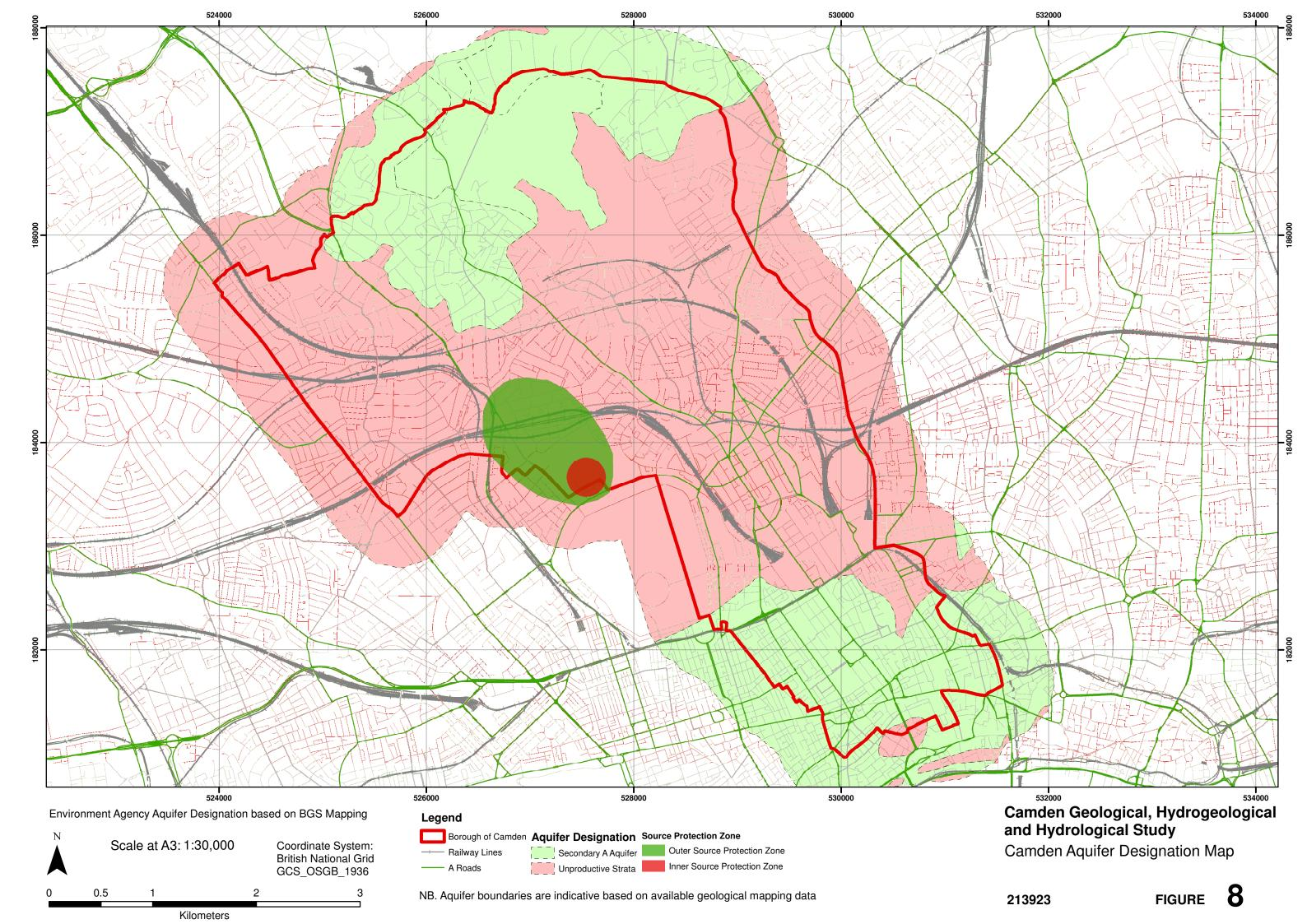
Scale 1:2500 (1 cm to 25 m)

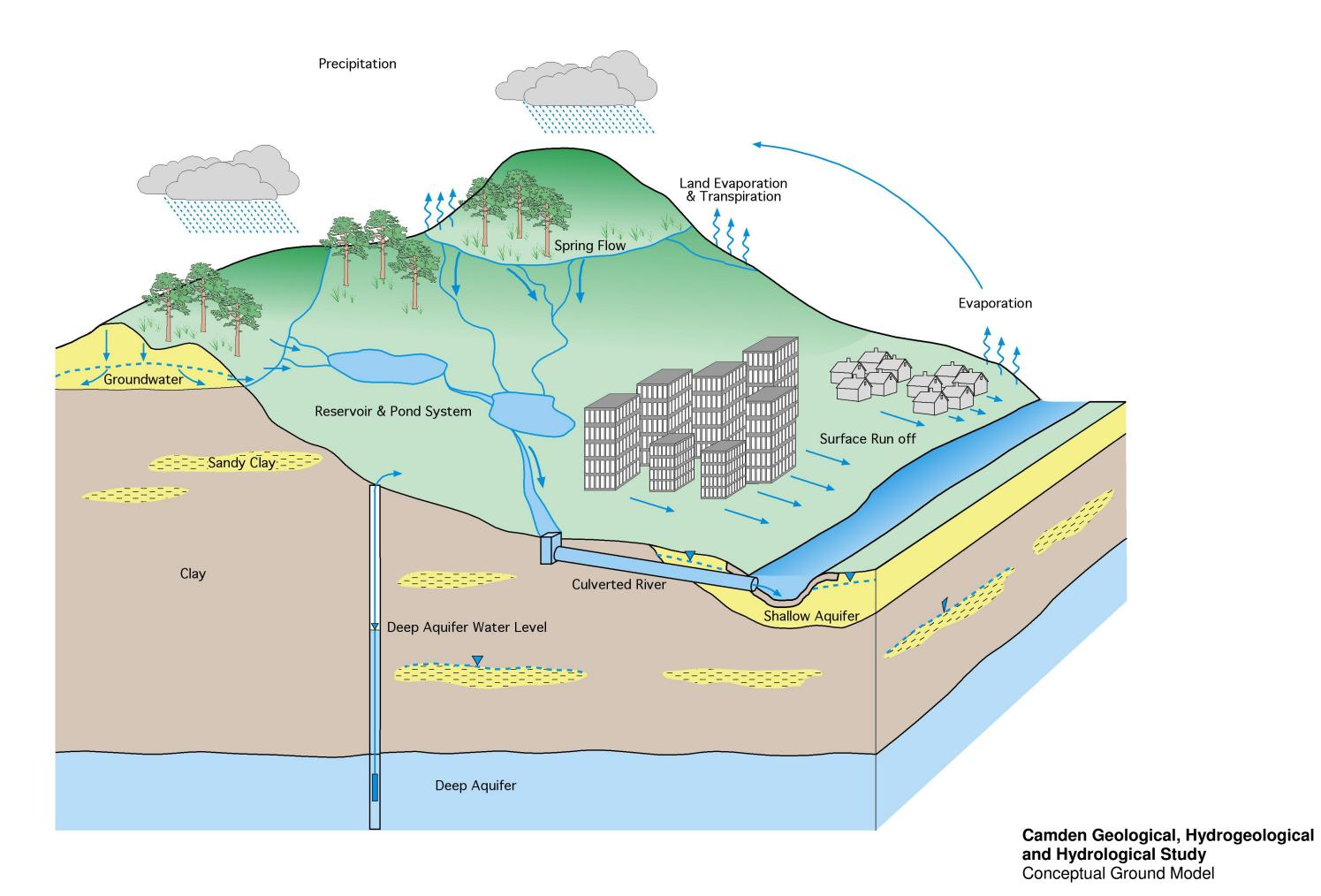


Source - British Geological Society, 1:50,000 Series England and Wales Sheet 256 – North London

Camden Geological, Hydrogeological and Hydrological Study
Geological Long Section (NW – SE)

213923 FIGURE





213923 FIGURE **9** 

